INTEGRATED PLANNING APPROACHES IN HIGHER EDUCATION: COLLABORATIVE EDUCATIONAL PROTOTYPE TOWARDS INTEGRATED APPROACHES IN THE PLANNING OF INCLUSIVE, PEOPLE-CENTRIC AND CLIMATE-RESILIENT CITIES







Project: 2022-1-EL01-KA220-HED-000089374 Erasmus+ Co-funded by the European Union. Views and opinions expressed are however those of

Co-funded by the European Union. Views and opinions expressed are however those of the author(s) only and do not necessarily reflect those of the European Union. Neither the European Union nor the granting authority can be held responsible for them.









поитепа

INTEGRATED PLANNING APPROACHES IN HIGHER EDUCATION: COLLABORATIVE EDUCATIONAL PROTOTYPE TOWARDS INTEGRATED APPROACHES IN THE PLANNING OF INCLUSIVE, PEOPLE-CENTRIC AND CLIMATE-RESILIENT CITIES **Project number: 2022-1-EL01-KA220-HED-00089374 Erasmus+**

Participatory Design and Planning: Cases from Practice (Greece) Date TBC

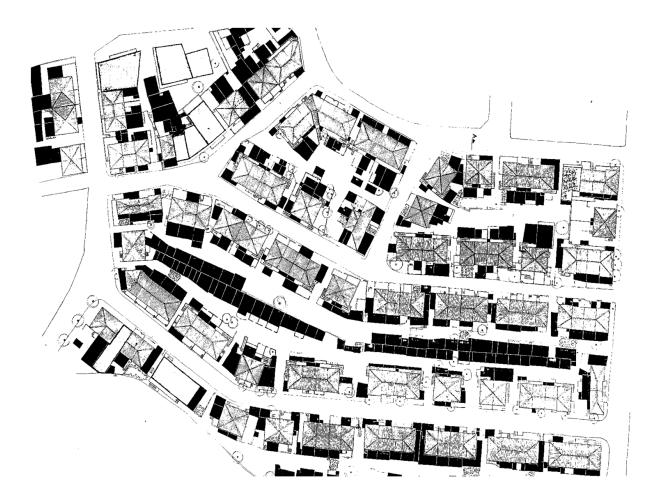
> Project: 2022-1-EL01-KA220-HED-000089374 Erasmus+ Co-funded by the European Union. Views and opinions expressed are however those of the author(s) only and do not necessarily reflect those of the European Union. Neither the European Union nor the granting authority can be held responsible for them.













Participatory Planning in a Centralized Governance System

Institutional Conditions and Challenges

A first "wave" during the 70s and 80s. Democratization of the political system but small steps in regard to "participatory planning".

A second (?) "wave" in the years after 2011.

Participation in the context of a centralized and hierarchical governance system.

Redevelopment of the old immigrants settlement in Thiva, Greece, 1985





Poster for Stakeholders Engagement, Sustainable Mobility Plan, Municipality of Palaio Faliro, Greece Greek Case



Participatory Planning in a Centralized Governance System

Institutional Conditions and Challenges

- European Policies: Introduction of Participatory Methods and Community Engagement into a variety of programs.
- Community Engagement is considered an important condition in the context of just transition and climate change adaptation.









Participatory Planning in a Centralized Governance System

Institutional Conditions and Challenges

- Bottom Up: Social movements, urban and environmental conflicts (Is it "participatory planning»?)
- Top down: European or national projects. Mainly consultation (Is it "participatory planning"?)
- New groups and approaches of experimental research and design















ΝΑ ΗΡΑΚΛΕΙΟ ΘΕΣΣΑΛΟΝΙΚΗ ΠΑΤ ΝΙΚΗ ΠΑΤΡΑ ΑΘΗΝΑ ΗΡΑΚΛΕΙΟ Θ Η.GR ΛΟΚΑΛΨΑΤCH.GR ΛΟΚΑΛΨΑΊ ΜΟΙ (= ΔΗΜΟΤΕΣ => ΔΗΜΟΙ (= ΔΗΜΟΤ ΚΗ ΕΠΙΚΟΙΝΩΝΙΑ ΣΥΜΜΕΤΟΧΗ ΕΠΊ Η ΕΛΕΓΧΟΣ ΔΡΑΣΗ ΕΛΕΓΧΟΣ ΔΡΑΣΙ ΕΡΓΑΣΤΗΡΙΟ []] 31/03 (-) 17:30-20:00 > ΚΟΙΝΩΝΙΚΟΣ ΧΩΡΟΣ ΙΔΡΥΜΑΤΩΝ







New Multiscalar Approaches to Participation in Greece

- Capacity Building and Training in Participatory Methods and Approaches
- New digital tools that enable citizen engagement and participation
- Community Engagement and Participation and Sustainable
 Development
- Design of Public Spaces







Strengthening Local Communities

Community Engagement and decision-making in Greek Municipalities

ΝΑ ΗΡΑΚΛΕΙΟ ΘΕΣΣΑΛΟΝΙΚΗ ΠΑΤ ΝΙΚΗ ΠΑΤΡΑ ΑΘΗΝΑ ΗΡΑΚΛΕΙΟ Θ Η.GR ΛΟΚΑΛΨΑΤCΗ.GR ΛΟΚΑΛΨΑΤ ΜΟΙ Φ ΔΗΜΟΤΕΣ ΔΗΜΟΙ Φ ΔΗΜΟΤ ΚΗ ΕΠΙΚΟΙΝΩΝΙΑ ΣΥΜΜΕΤΟΧΗ ΕΠΙ Η ΕΛΕΓΧΟΣ ΔΡΑΣΗ ΕΛΕΓΧΟΣ ΔΡΑΣΙ ΕΡΓΑΣΤΗΡΙΟ 31/03 17:30-20:00

Λοκαλwatch - Citizen Engagement Platform



Public Participation Planning Project for the Sustainability of Greek Island Gavdos







Λοκαλwatch InPlanEd Citizen Engagement Platform

Localwatch is a platform that aspires to allow citizens to monitor the activities of their local representatives, and to communicate directly with them, giving citizens the opportunity to experience a sense of effective participation in the community and the ability to improve their daily lives.







Citizen Engagement Platform

Vouliwatch (lead partner) Commonspace ACF Funding Scheme - Bodossaki Foundation


Participatory methods in the preparation of the platform of "localwatch"

- 4 Municipalities (Athens, Thessaloniki, Heraklion, Patra)
- 8 workshops (citizen ideas platform tools testing)
- More than 100 participants (citizen groups, minority groups representatives, local administration representatives etc.)

The events took place between Jan 2022 and Jan 2023.

Platform launch (December 2023)







Citizen Engagement Platform

Main Components of the Platform:

- ASK THE POLITICIANS
- SHARE YOUR IDEAS
- CO-CREATING THE BUDGET
- PARTICIPATORY ACTIONS
- EVALUATE YOUR MUNICIPALITY







Citizen Engagement for Sustainable Development

Gavdos

The "Public Participation Planning Project for the Sustainability of Greek Island Gavdos" is a multidisciplinary approach designed for a small island located under Crete, in Greece. This work seeks to deal with the decreasing population, lack of job/social opportunities, and inadequate infrastructure through public involvement. The sustainable development plan aims to create communities by including inhabitants, actors, and agents interested in participating in the Cultural, Local, Energy, Production, Research, and Visitors' Communities.

The implemented toolkit includes interactive and participatory workshops, digital applications, tailor-made questionnaires, and innovative handcrafted models (such as the spatial SWOT analysis).

InPlanEd

ΜΟΔ

Συμμετοχικός Σχεδιασμός

για τη Βιώσιμη Ανάπτυξη

Συναίνεση, συνεργατισμός, αλληλεγγύη

Σχεδιασμός έργων, μέτρων, δράσεων, χωρικών πολιτικών

Στήριξη του υφιστάμενου πληθυσμού και προσέλκυση νέων μόνιμων κατοίκων Σύμπραξη Δήμου, Κατοίκων, Επιχειρήσεων και Κοινωνίας των Πολιτών

Δημιουργία κοινού οράματος





Stakeholder Engagement and Community Participation Workshops






Stakeholder Engagement and Community Participation Workshops



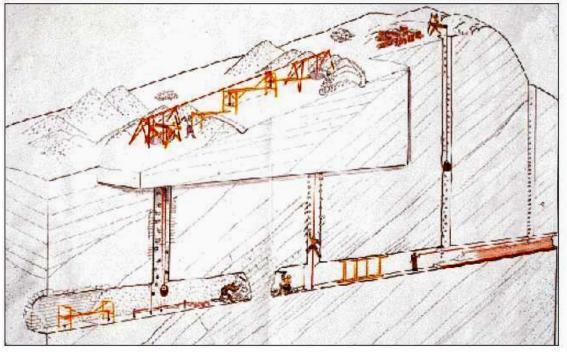




Stakeholder Engagement and Community Participation Workshops







Construction method of the Hadrian Aqueduct (Manolis Korre)

Cultural HIDRANT InPlanEd Culture, Participation and the

Subterranean roman Hadrian Aqueduct

Reclamation of Public Space

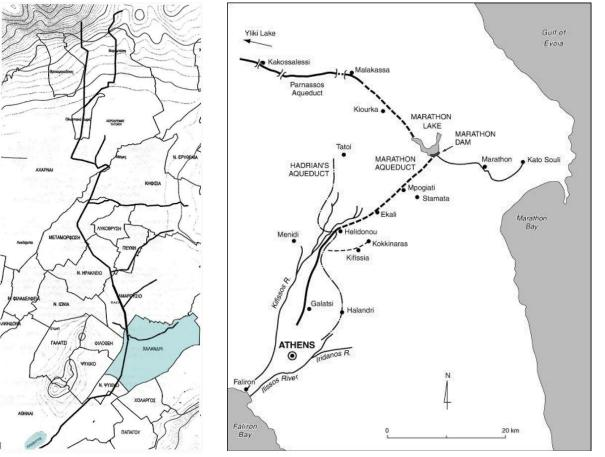
The Hadrian Aqueduct is one of the most complex and impressive works of the Roman period in Athens.

Construction: 125 - 140 AD. (Roman emperors Hadrian and Antoninus) in order to satisfy the increased water supply needs of the city.

Built underground: maximum height of 2 m, width of 50 cm, depth till 40 meters below the surface, transporting water only by gravity and abstracting groundwater along its route.







About 25 km long, from Mt Parnitha to Kolonaki

Indicative drawing of the Hadrian's aqueduct and the Marathon dam aqueduct tunnel (EYDAP) (Koumparelis, Maria Kaika)



Culture, Participation and the Reclamation of Public Space

Subterranean roman Hadrian Aqueduct

Total length: 25 km, from Mount Parnitha to Kolonaki (center of Athens), crosses 8 municipalities and includes several secondary aqueducts that collected water.

Vertical wells: dug every 30-40 meters.

- preserved and lined with stonework to serve for the cleaning and maintenance of the aqueduct
- terrestrial traces of the aqueduct, still visible in several parts of the city.



Quick timeline and uses

2nd century AD: build between 125 and 140 AD, to satisfy the increased water supply needs of the city

Till 1458: water supply of the Athens area

1458-1833 (Turkish occupation of Athens): abandoned (lack of maintenance)

From 1833 till 1960: gradual increase of the population and problem of the city's water supply,

- maintenance work, the Aqueduct is operational again,
- main source of water for Athens till 1930 (Marathon Dam)

From 1960 till now: abandoned due to urban water pollution > 60 years of shutdown

- The Aqueduct continues to function on its own, transporting significant quantities (non-potable waters) and abstracting groundwater along its route. Its different parts nearly independent to each other support its ability to irrigate different areas (but it's currently used in a few cases).

- E.g. : Municipality of Metamorfosi, irrigation of all urban green areas in the area since 1999



Culture, Participation and the Reclamation of Public Space

Subterranean roman Hadrian Aqueduct











Culture, Participation and the Reclamation of Public Space

"Cultural HIDRANT" project in Halandri

Cultural H.ID.R.A.N.T. is for "Cultural Hidden Identities ReAppear through Networks of Water"

UIA: The project was selected and funded through the European action program, Urban Innovative Actions (UIA), which aims to promote sustainable urban development.

Coordinator: Municipality of Halandri

Partners: EYDAP, Commonspace Co-op, Thymio Papayannis and Associates Inc, Mediterranean Institute for Nature and Anthropos, Institute of Regional Development of Panteion University, AMKE "Ohi Paizoume" / UrbanDig Project, Ephorate of Antiquities of East Attica











the regeneration of Hadrian routes,

Culture Community



the co-transformation of certain spots into Hadrian-watered 'urban gardens'.

Underground Identity



Culture, Participation and the **Reclamation of Public Space**

Hadrian Aqueduct as an environmental and cultural commons

- The project employs Hadrian Aqueduct as a vehicle to reveal the local cultural capital, tangible and intangible heritage of Halandri through water networks, beyond the usual 'sightseeing' approach and towards the reconstitution of its contemporary use-value as heritage and water commons and potential community network.
- The citizens and institutions of the city of Halandri actively participate in the project through interactive workshops, participatory planning, and cultural activities.

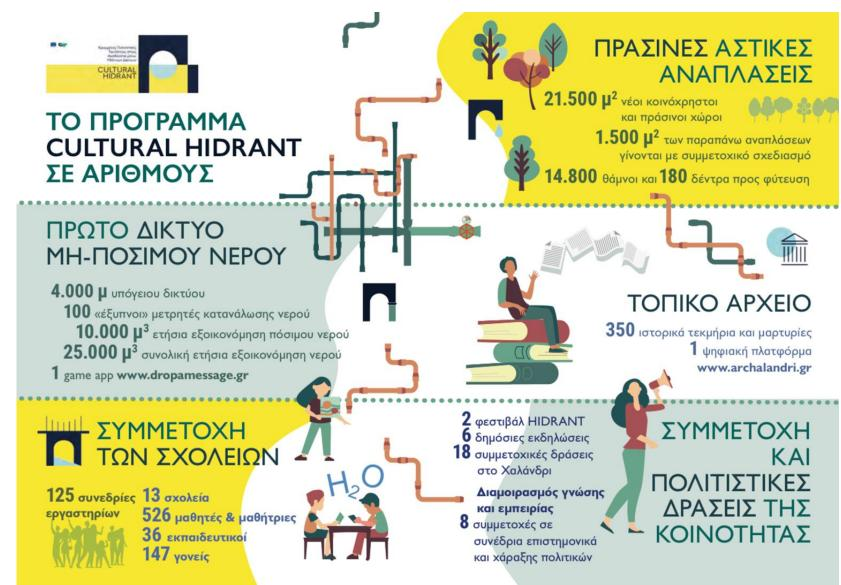






Participatory process - multiple stakeholders from local community

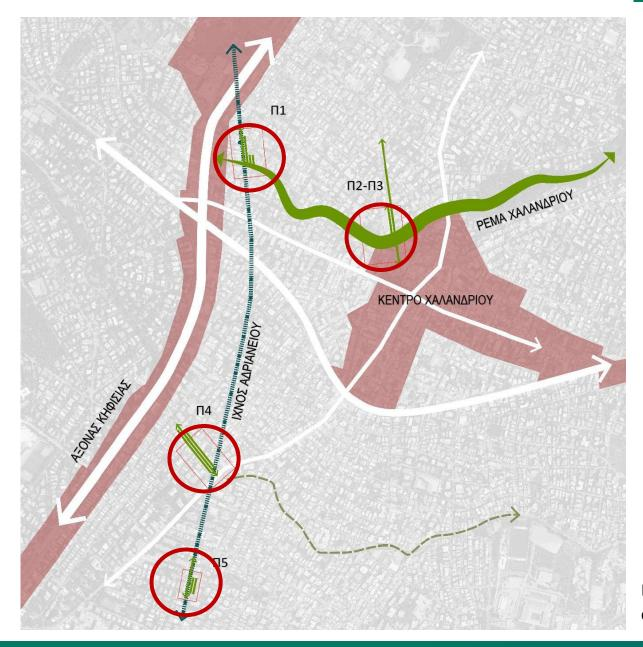




Participatory process multiple stakeholders from local community









Urban Regeneration - Areas of intervention





department
 students
 capacity building workshops
 participatory design workshops

secondary school 18 students 3 capacity building workshops

7°

6 participatory design workshops



18 students2 capacity building workshops6 participatory design workshops

section
 students
 participatory design workshops
 final event at the Festival



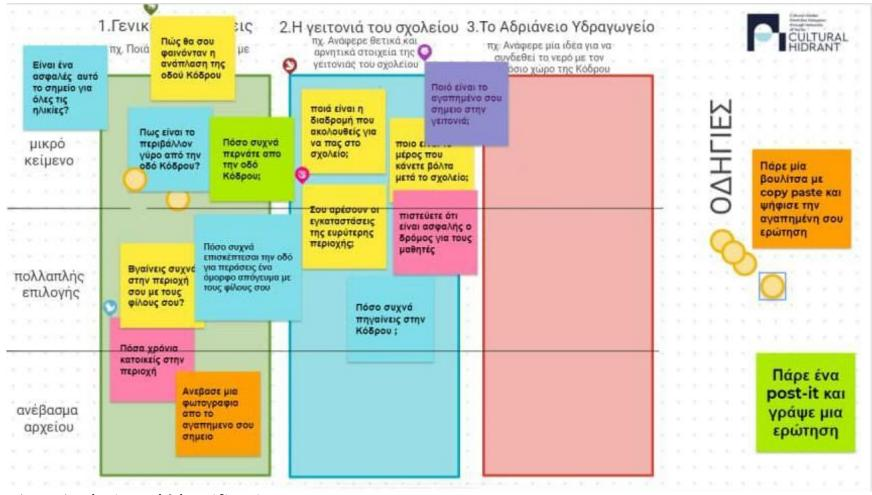
Culture, Participation and the Reclamation of Public Space

Participatory workshops with school communities

The first participatory design workshops of Cultural H.ID.R.A.NT. were implemented between November 2020 -June 2021 in the 7th Secondary School, the 4th High School, the 6th Secondary School and the 12th Primary School of Chalandri.



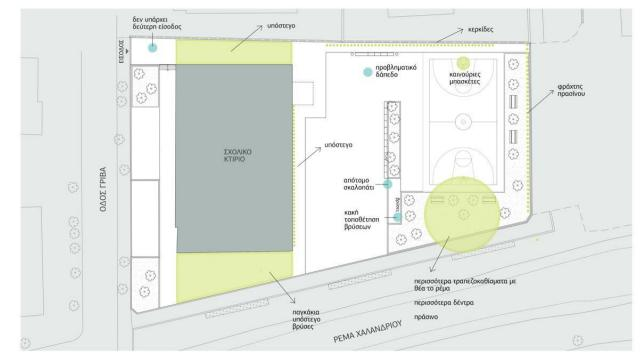




Area Analysis and Identification







Area Analysis and Identification

POSITIVE Large courtyard Basketball Court Enough Green Benches Plenty of free space

NEGATIVE

Lack of second entry. Faucets (at a sharp point) Poorly maintained floors Lack of shelter. Lack of greenery in the yard Steep terrace in the middle of the yard

IDEAS

Field maintenance More benches and creating stands Replacing faucets and creating new ones New plantings Green fence next to the field To install sheds







. 9









thank you!



INTEGRATED PLANNING APPROACHES IN HIGHER EDUCATION: COLLABORATIVE EDUCATIONAL PROTOTYPE TOWARDS INTEGRATED APPROACHES IN THE PLANNING OF INCLUSIVE, PEOPLE-CENTRIC AND CLIMATE-RESILIENT CITIES





commonspace















